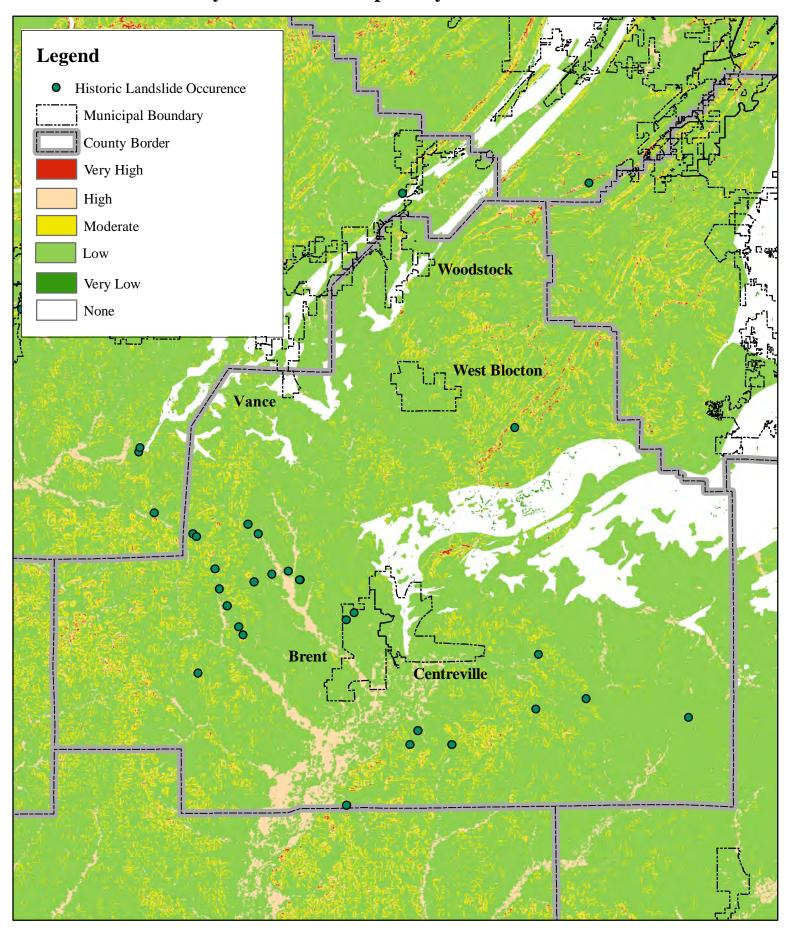
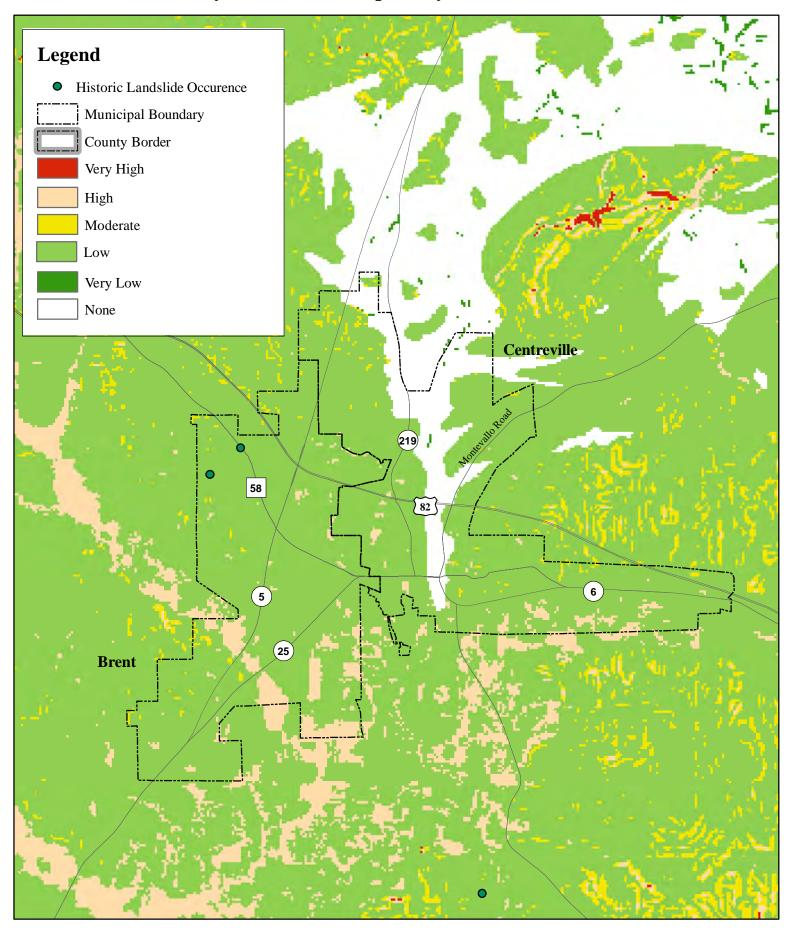
Appendix D

Landslide Susceptibility and Historical Occurrences

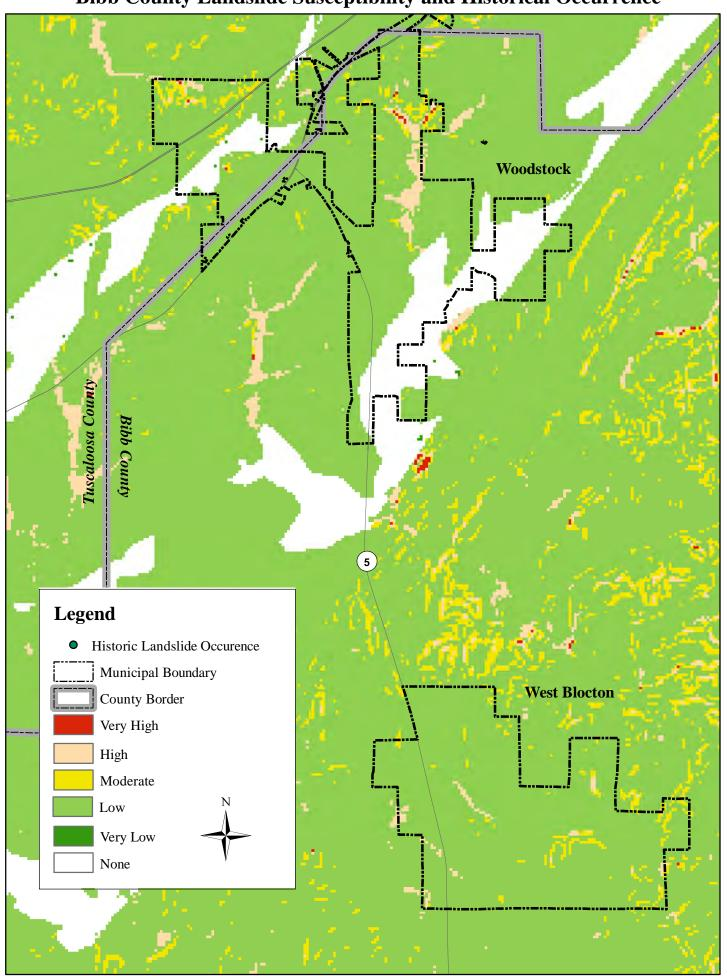
Bibb County Landslide Susceptibility and Historical Occurrence

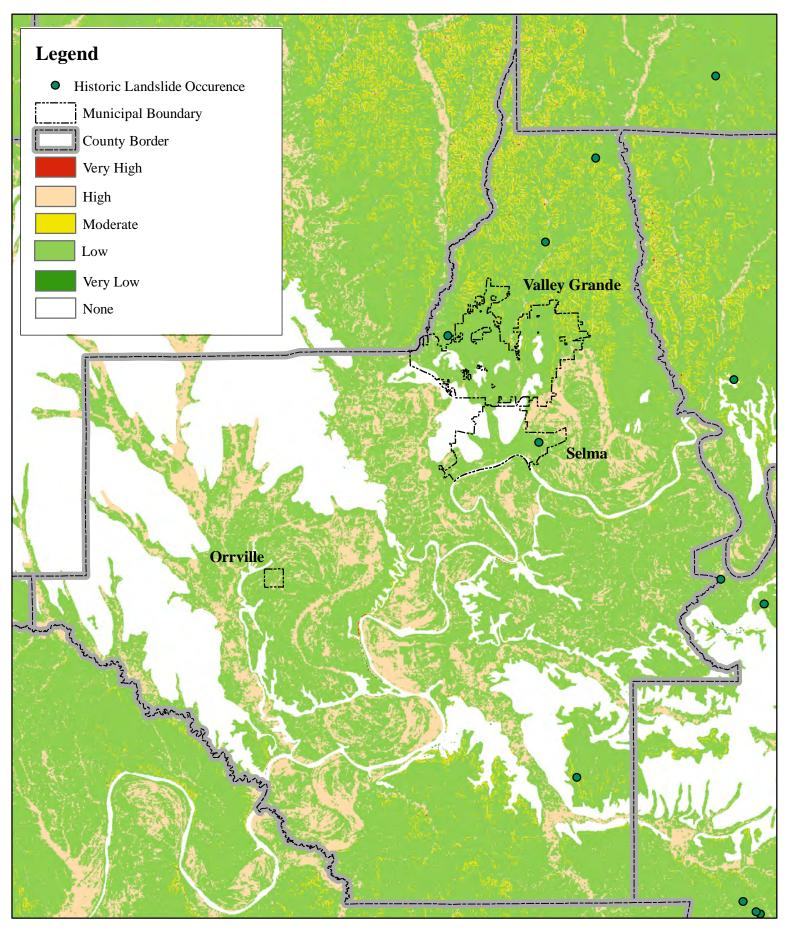


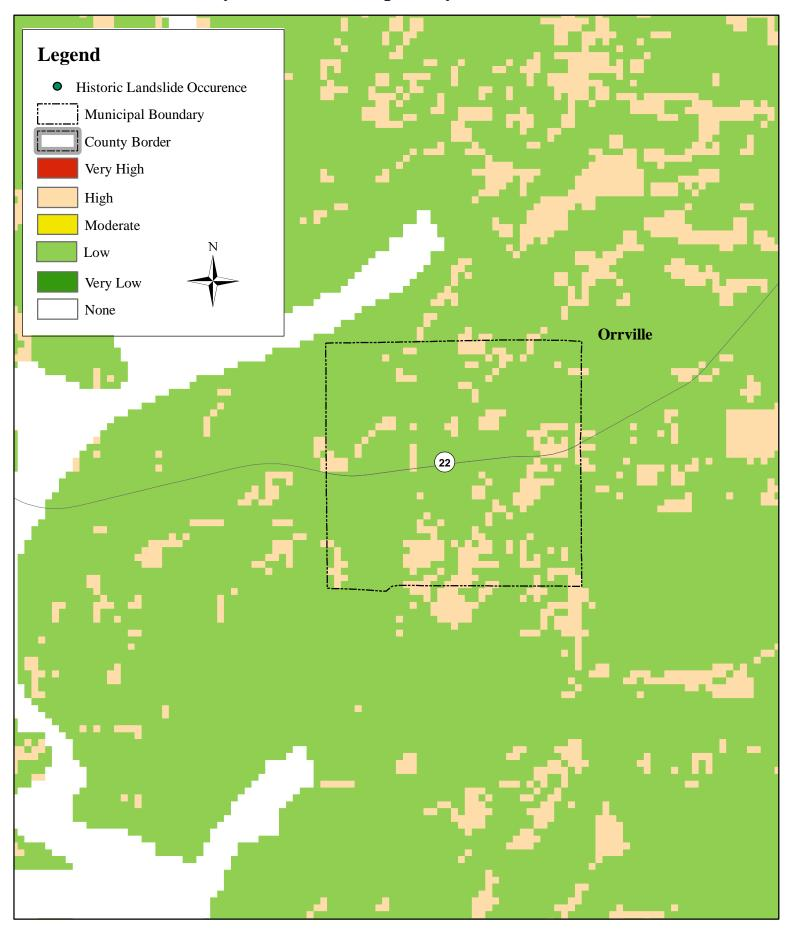
Bibb County Landslide Susceptibility and Historical Occurrence

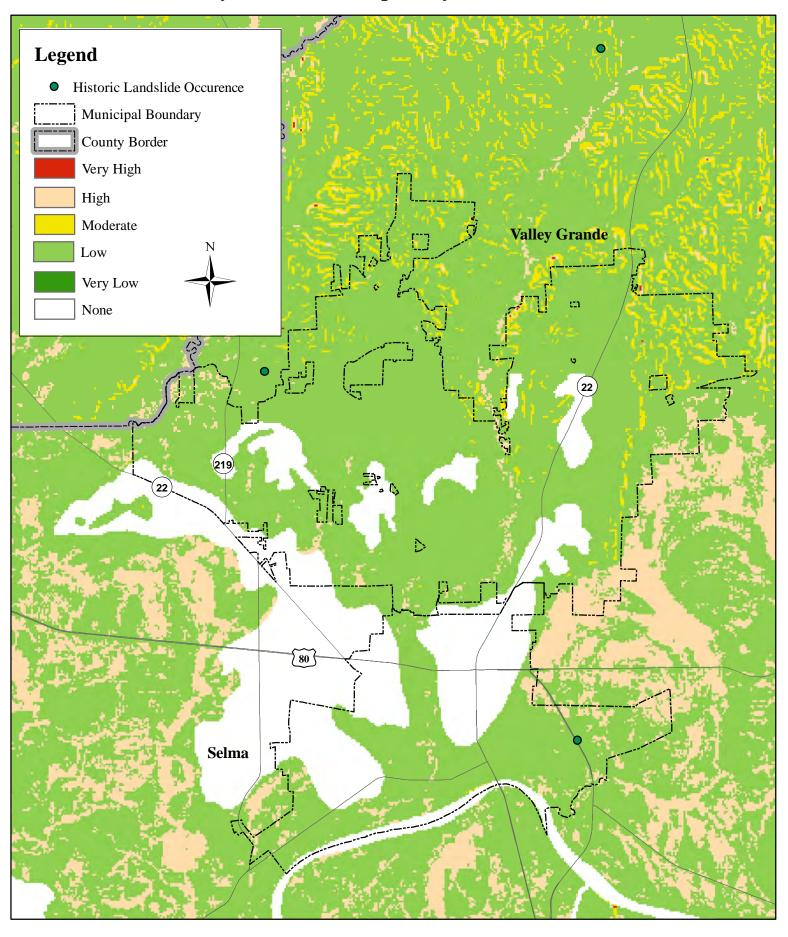


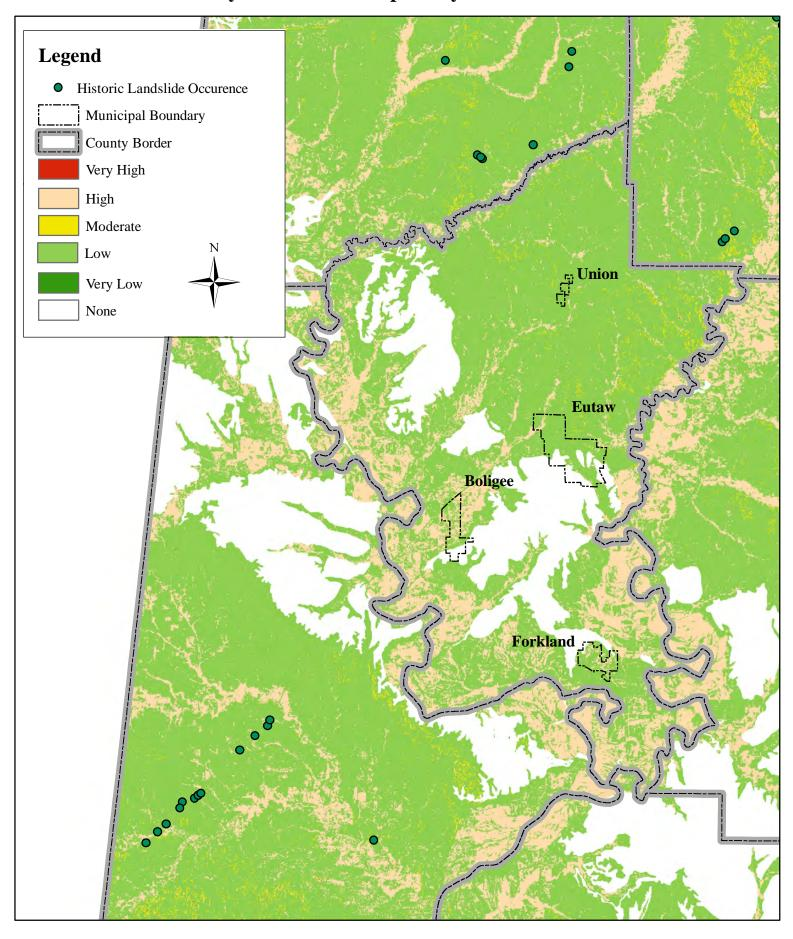
Bibb County Landslide Susceptibility and Historical Occurrence

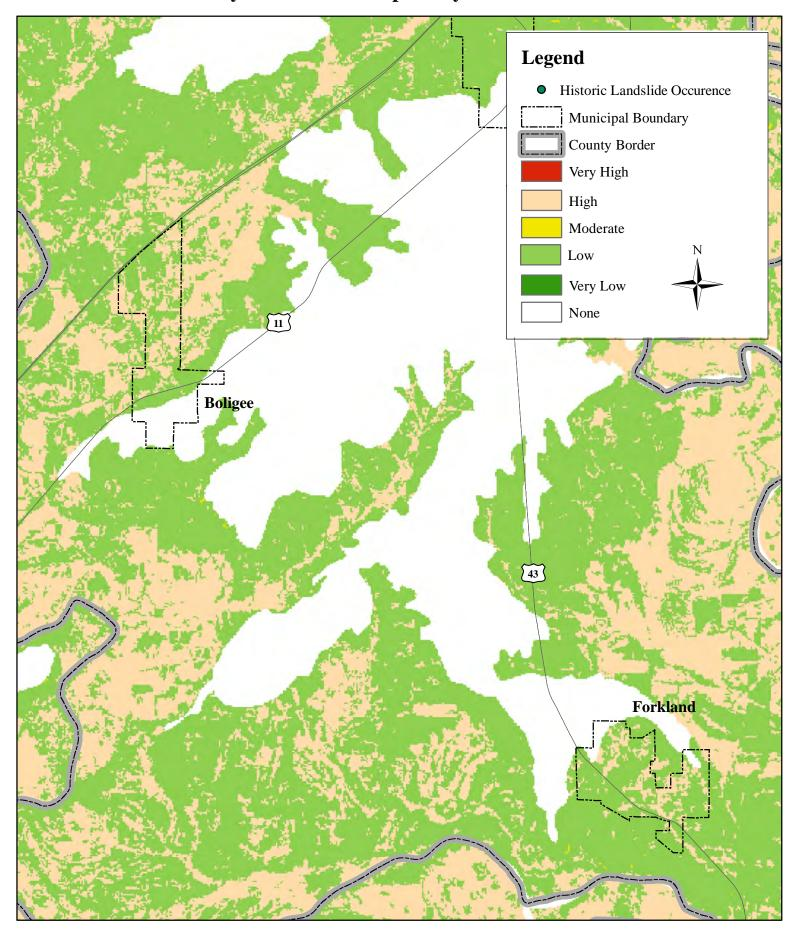


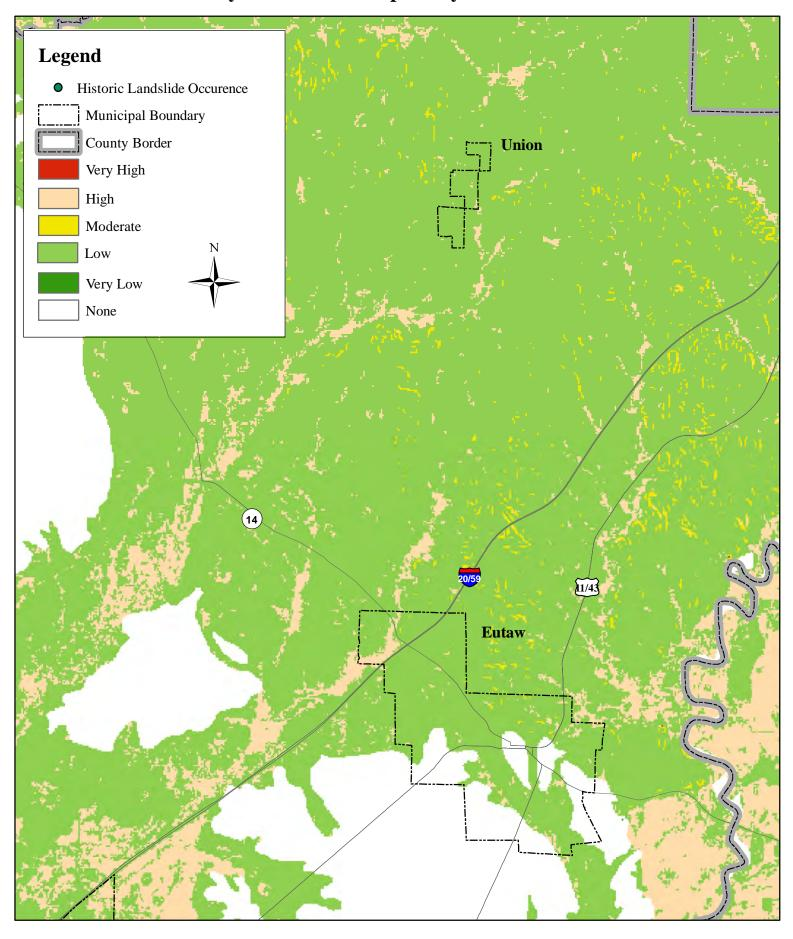




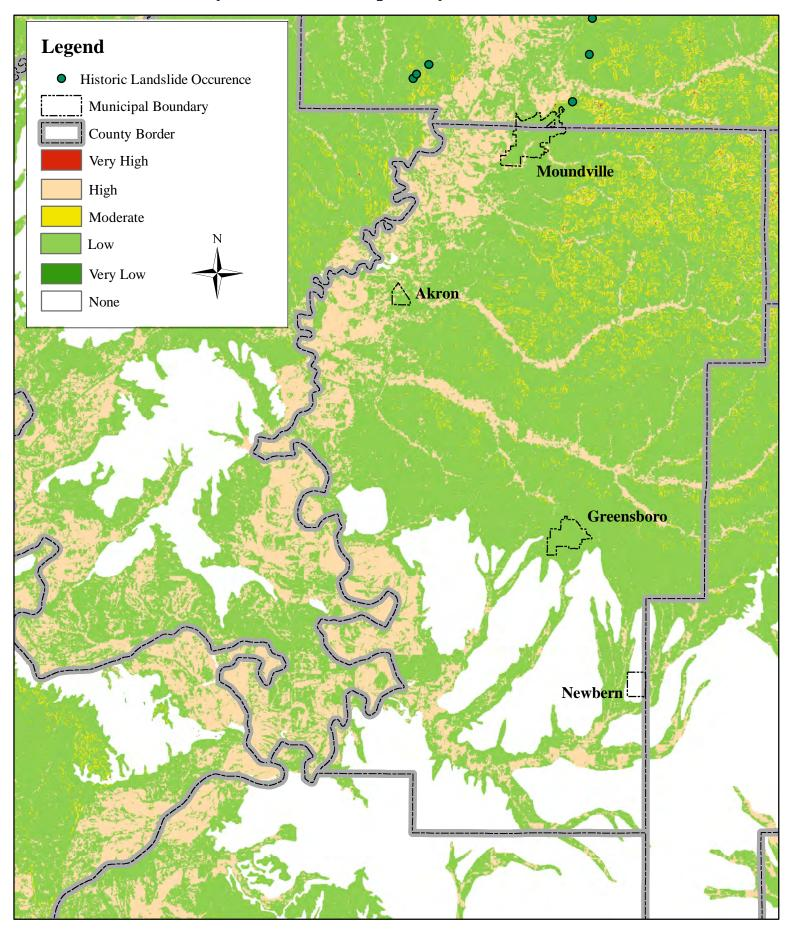




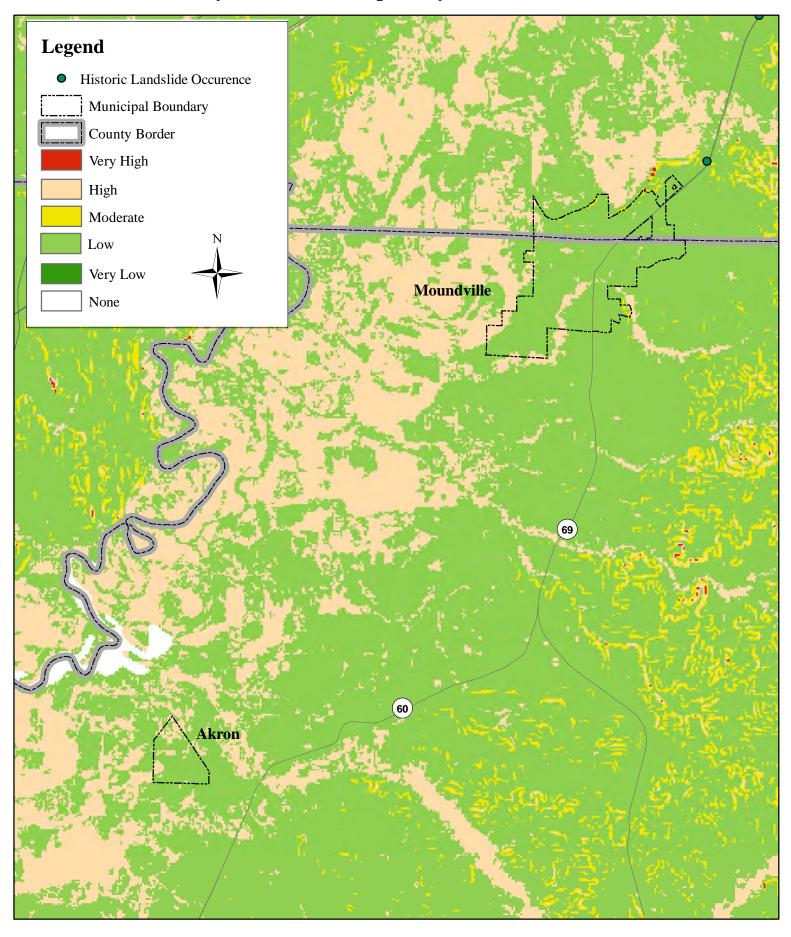




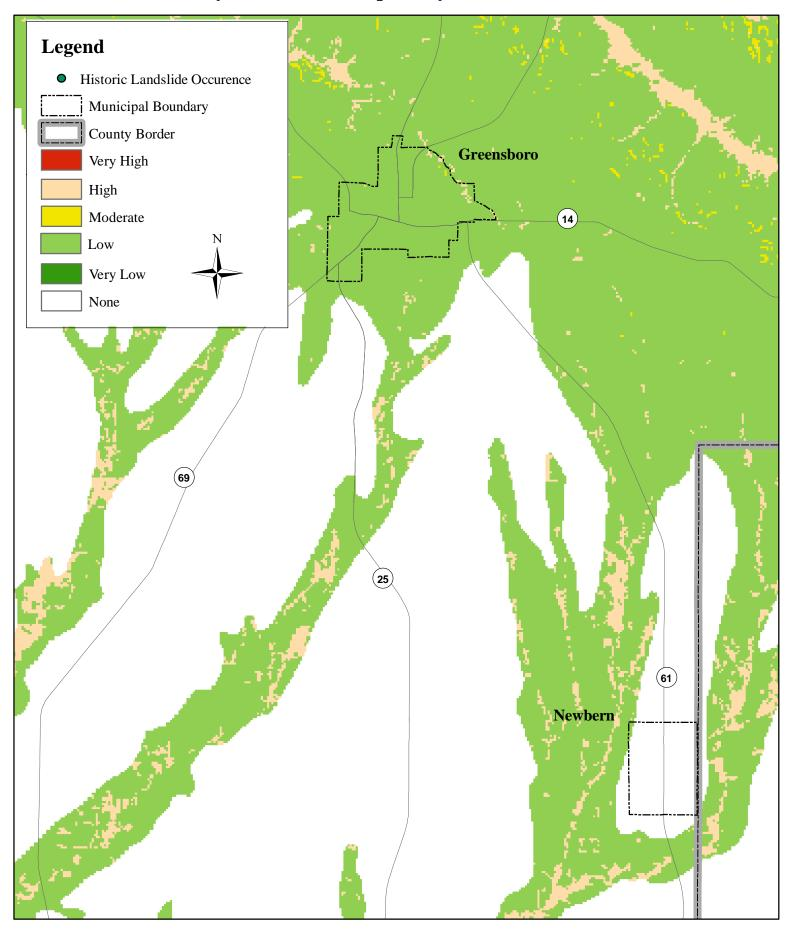
Hale County Landslide Susceptibility and Historical Occurrence

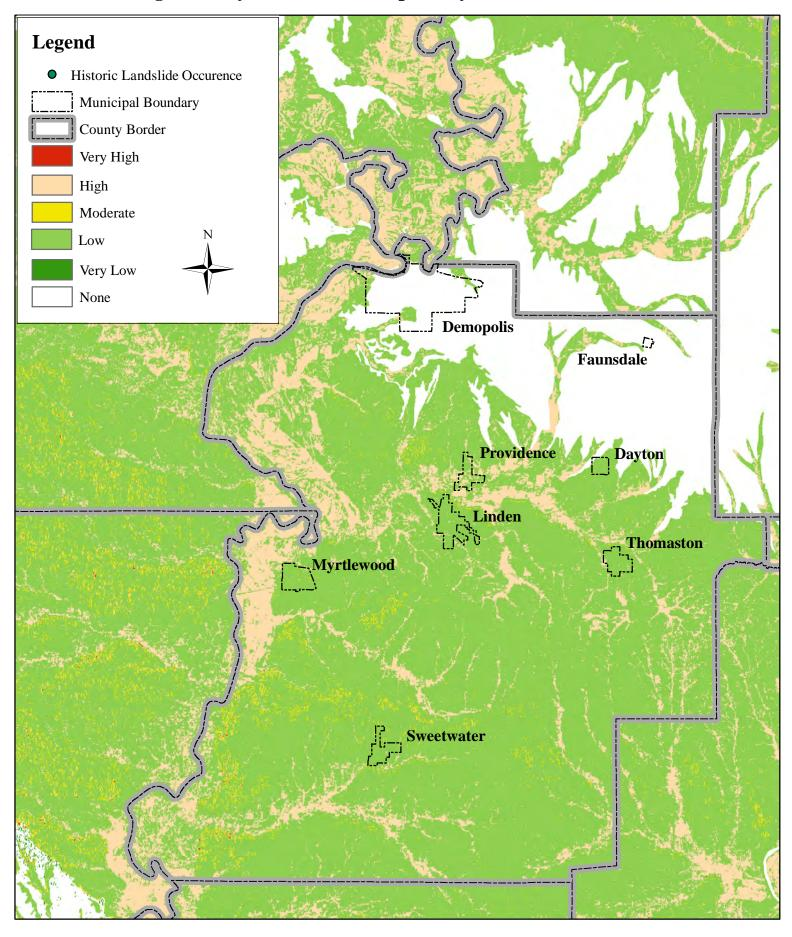


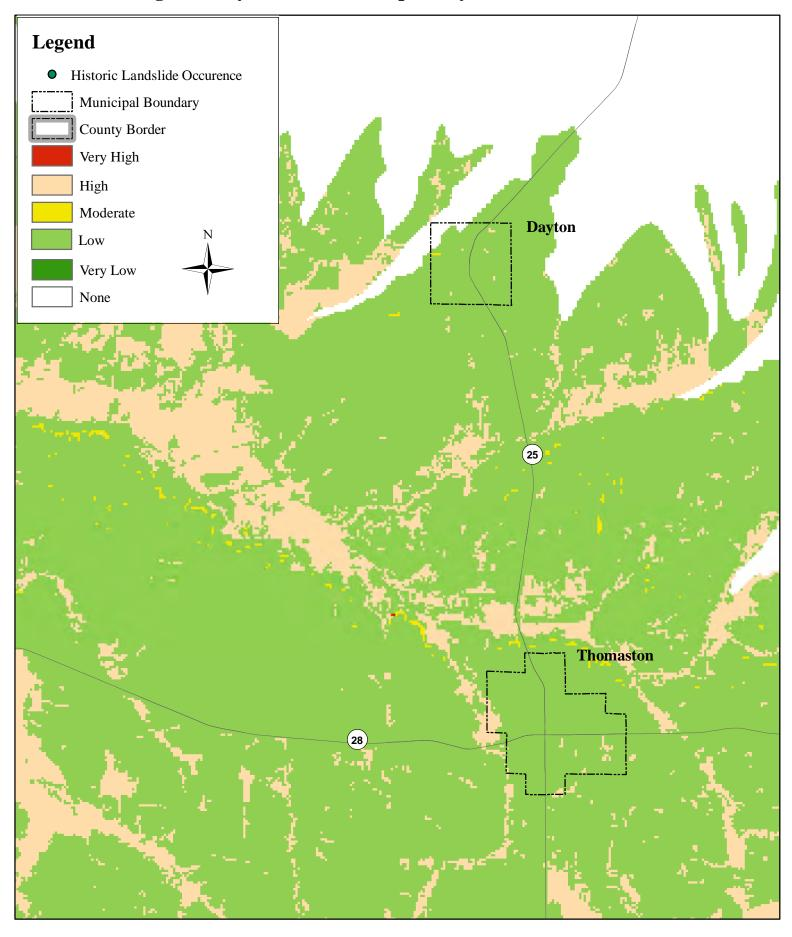
Hale County Landslide Susceptibility and Historical Occurrence

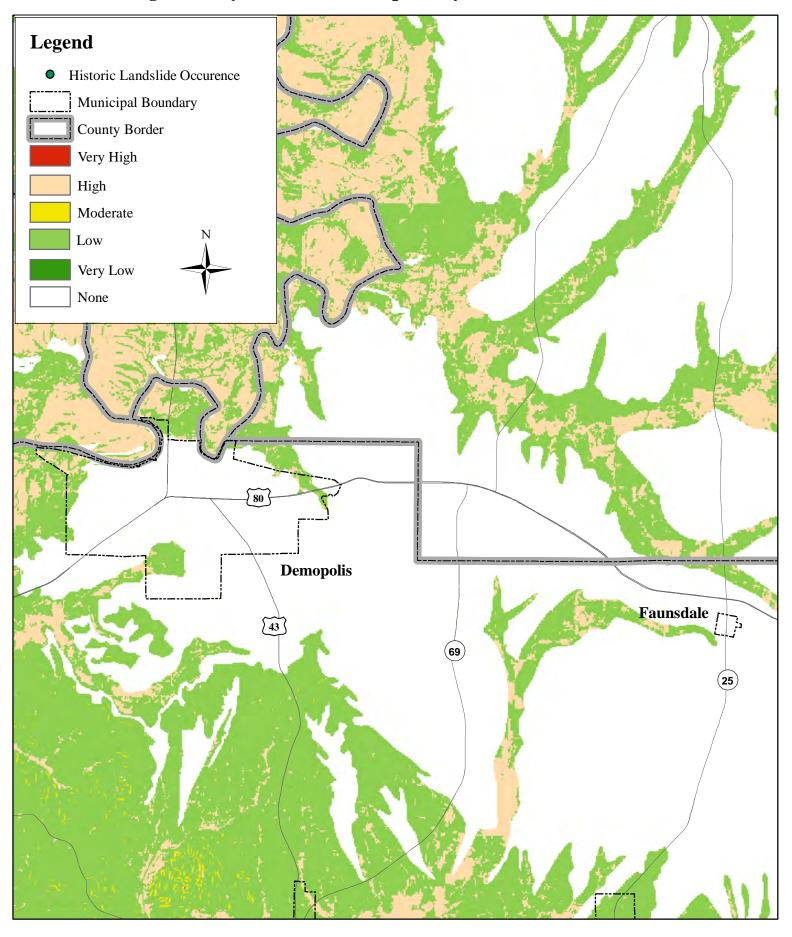


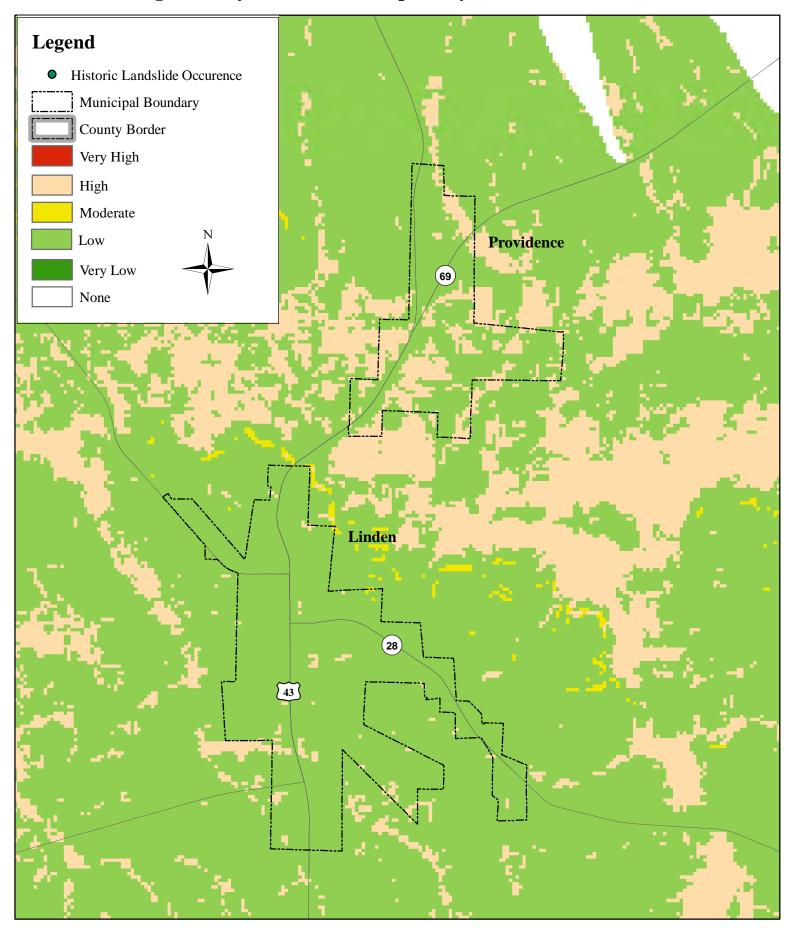
Hale County Landslide Susceptibility and Historical Occurrence

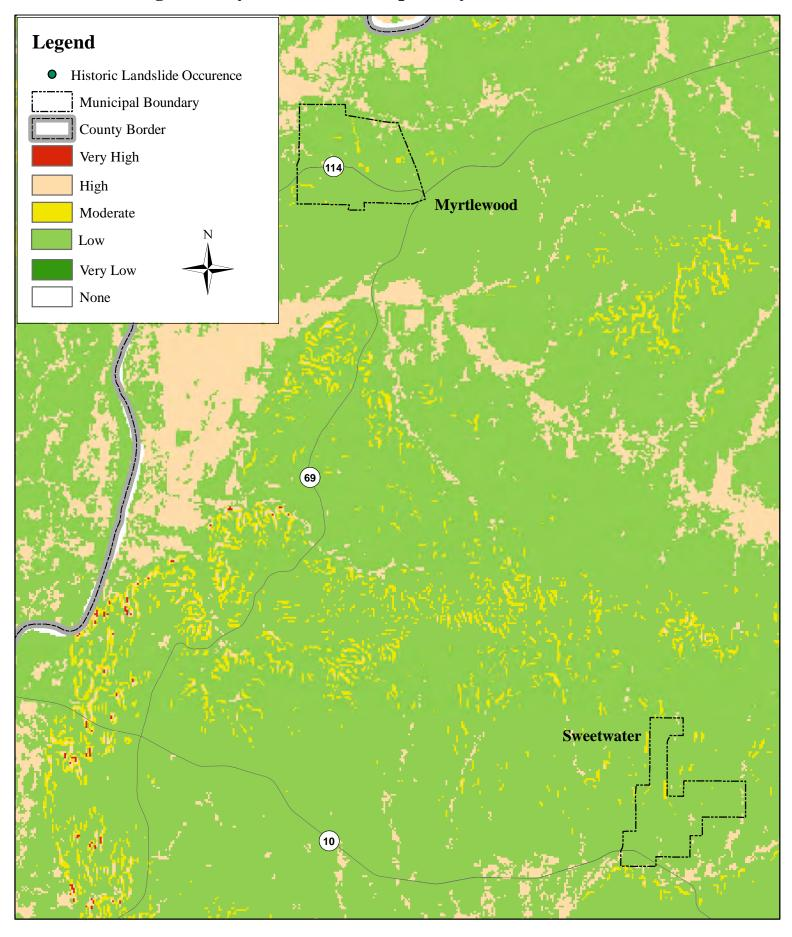


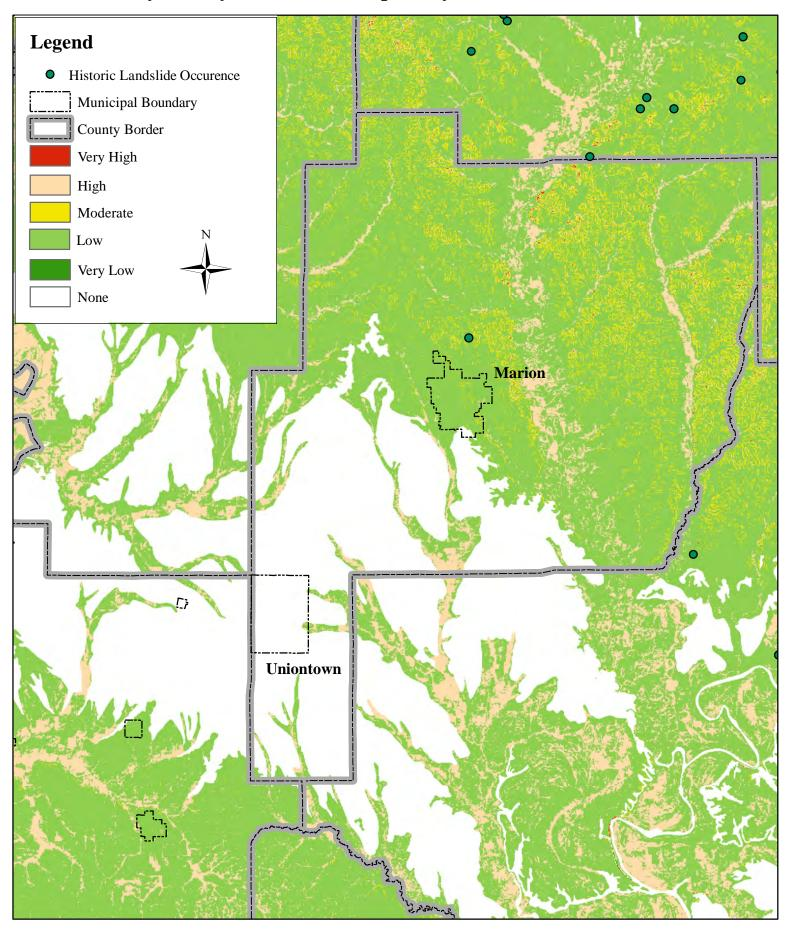


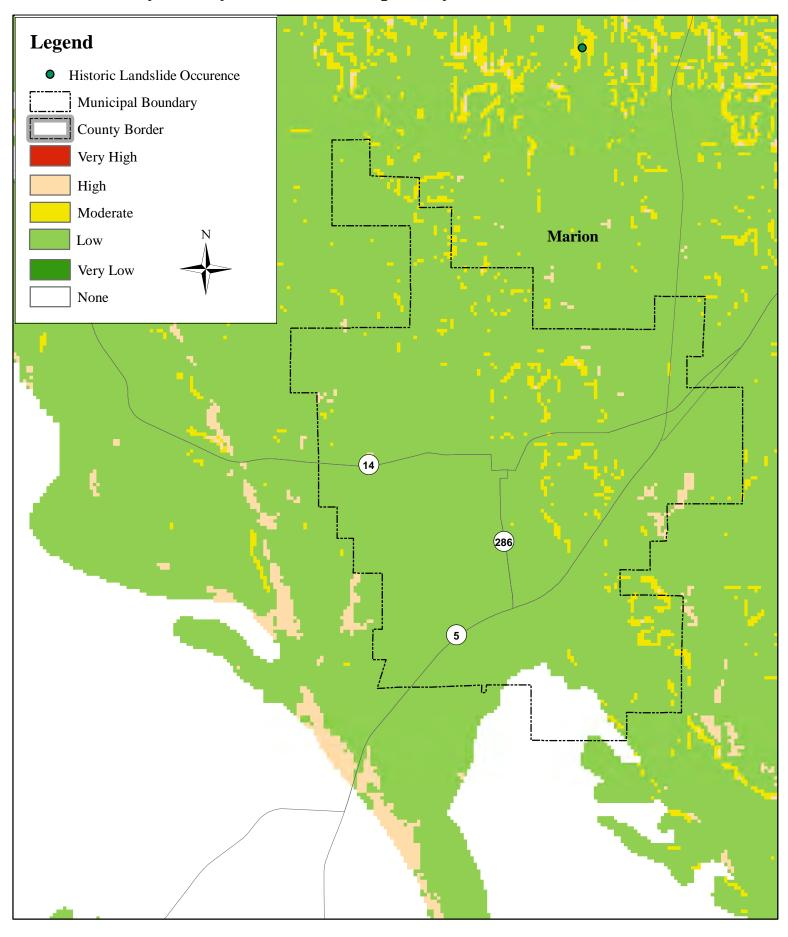


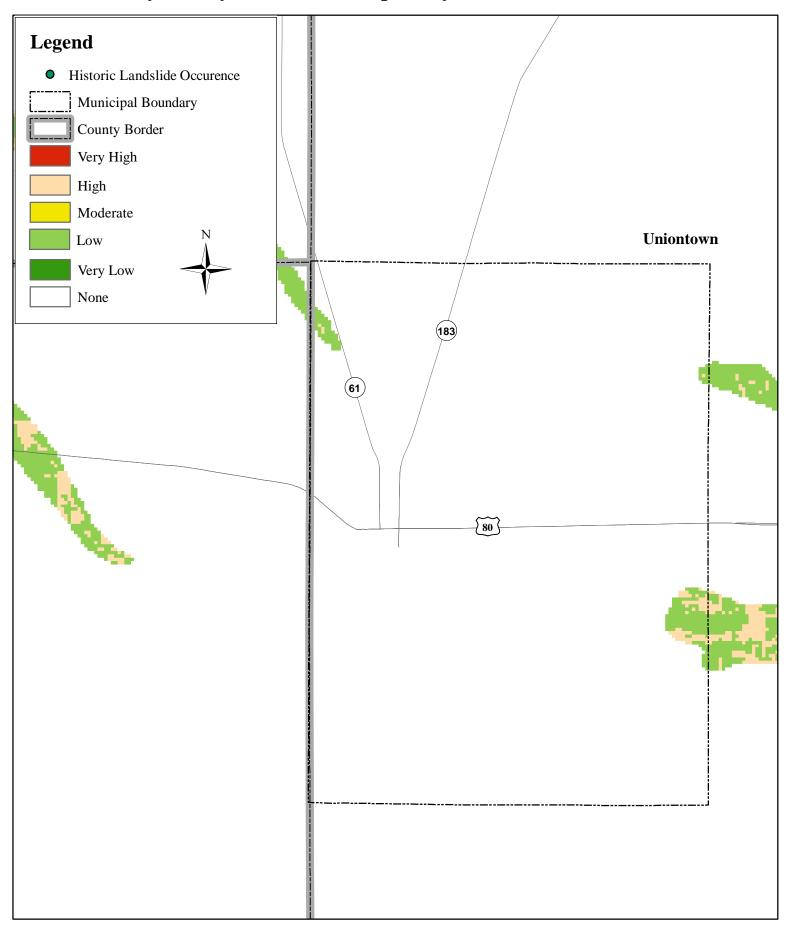




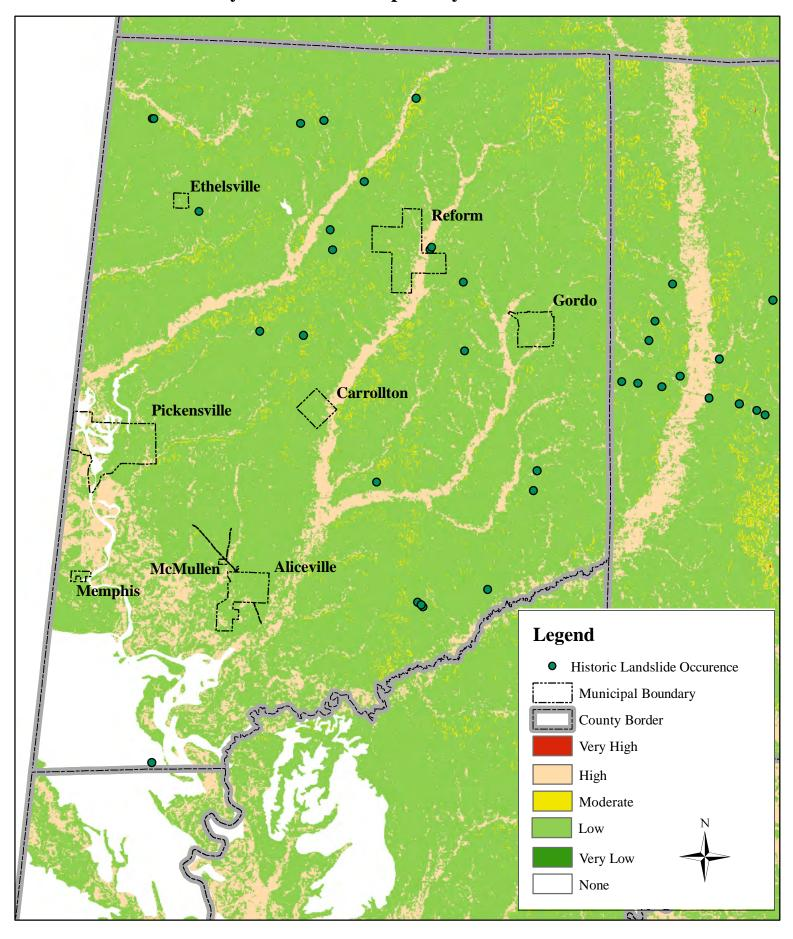




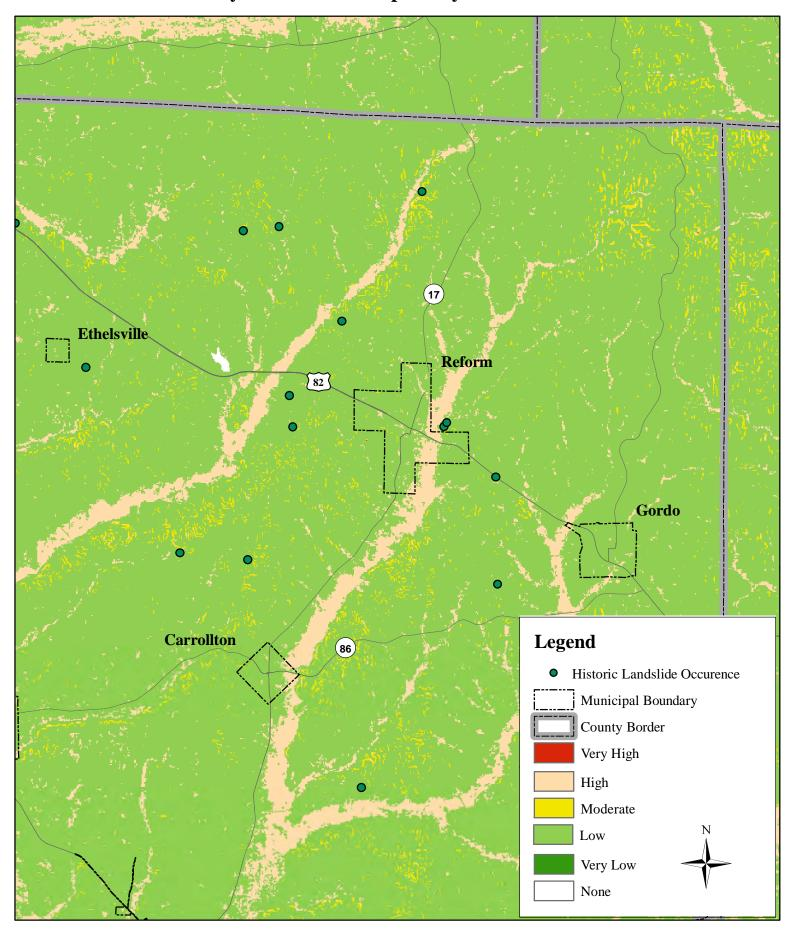


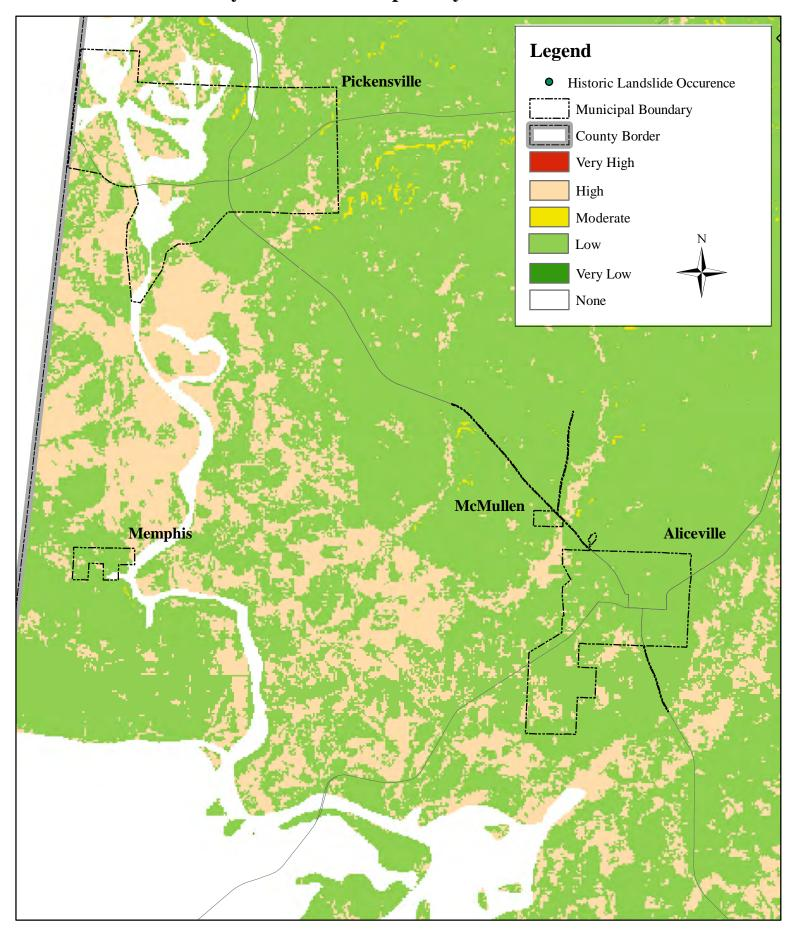


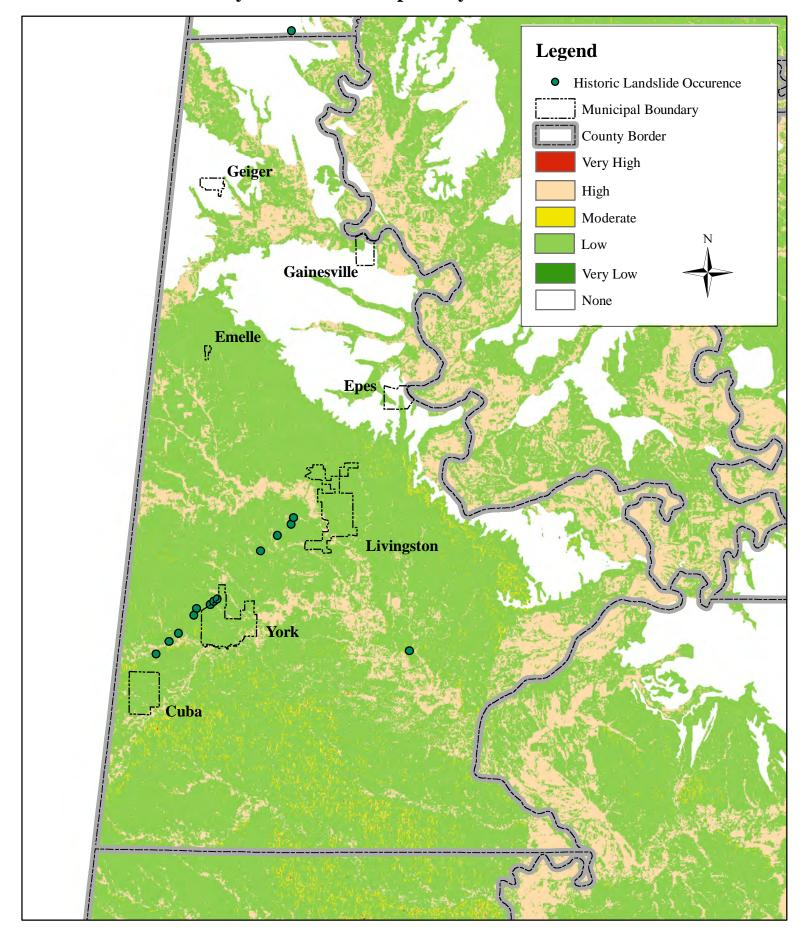
Pickens County Landslide Susceptibility and Historical Occurrence

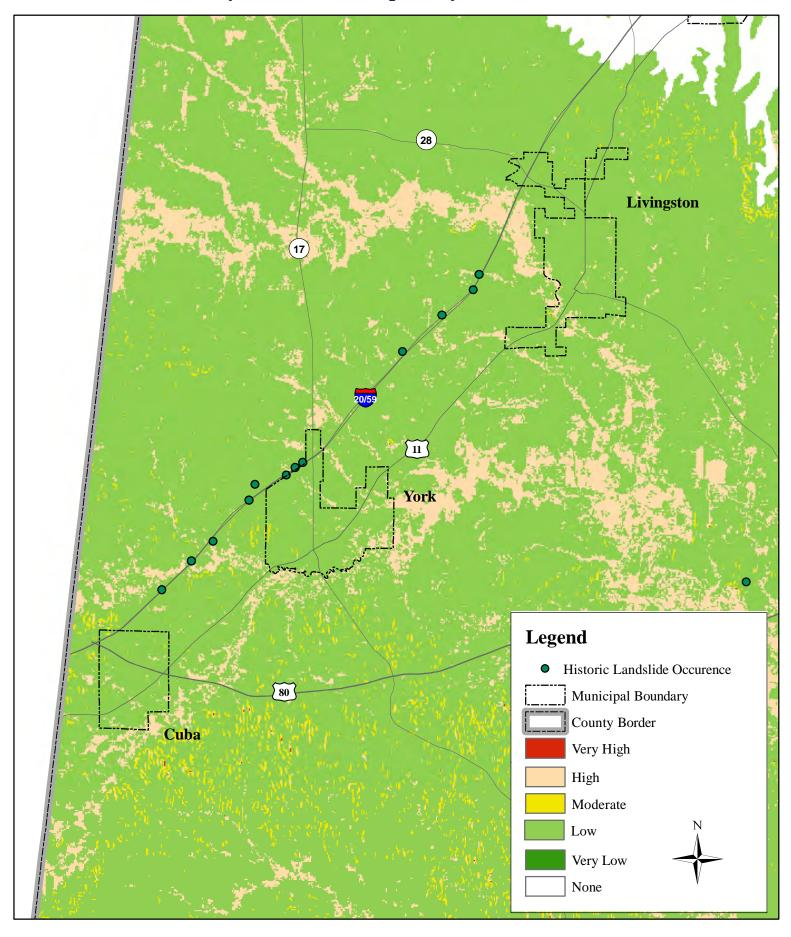


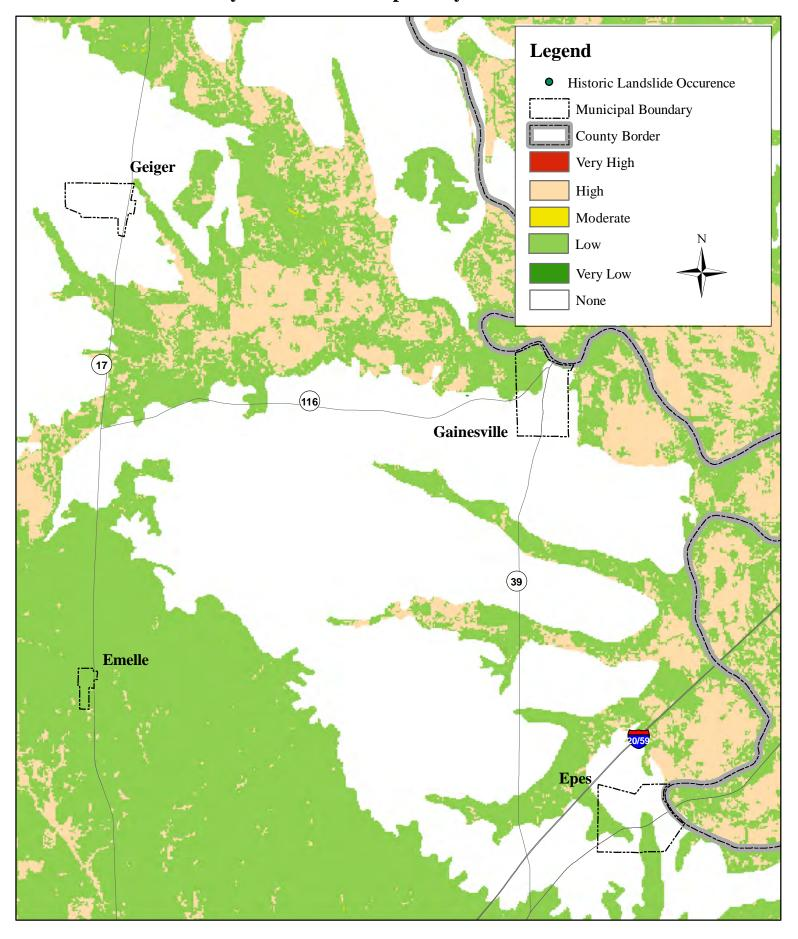
Pickens County Landslide Susceptibility and Historical Occurrence



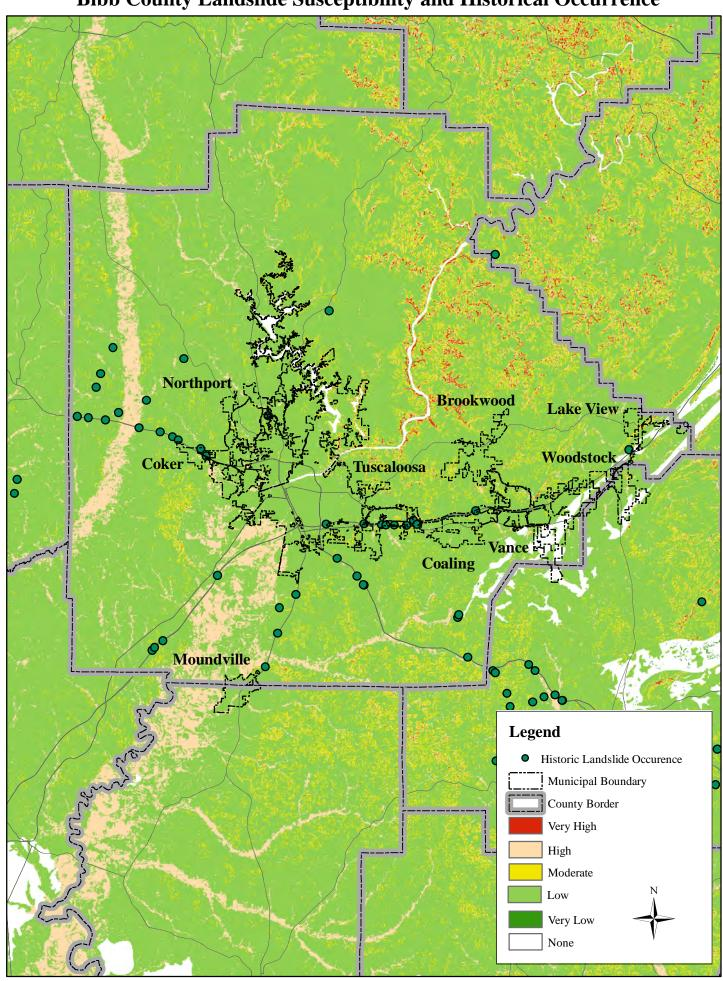


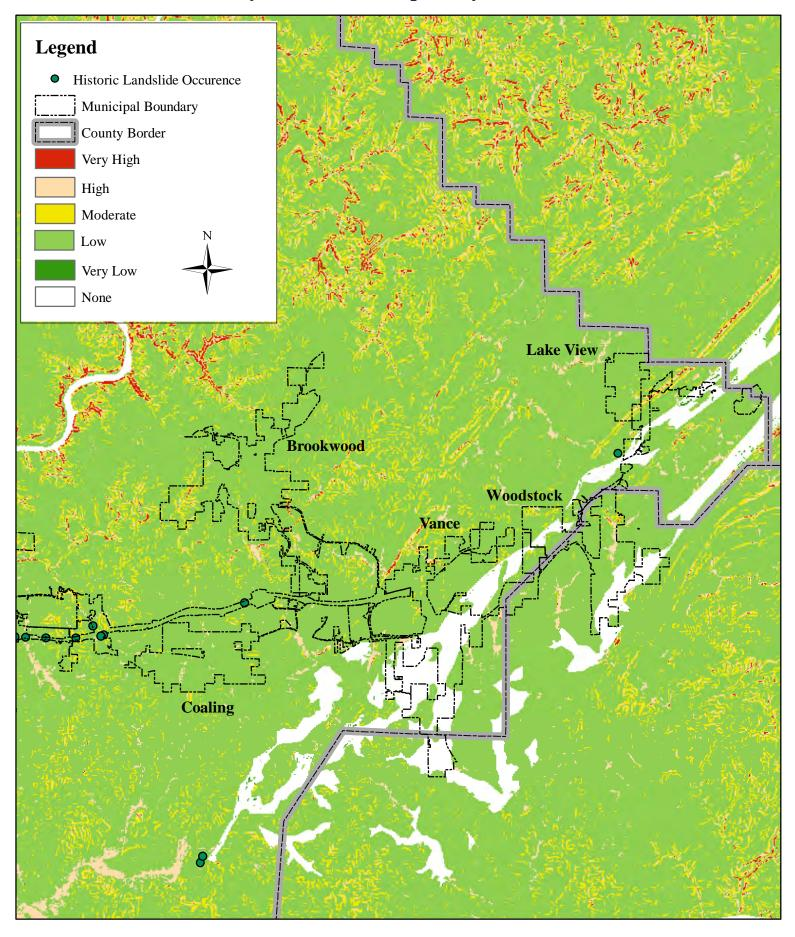


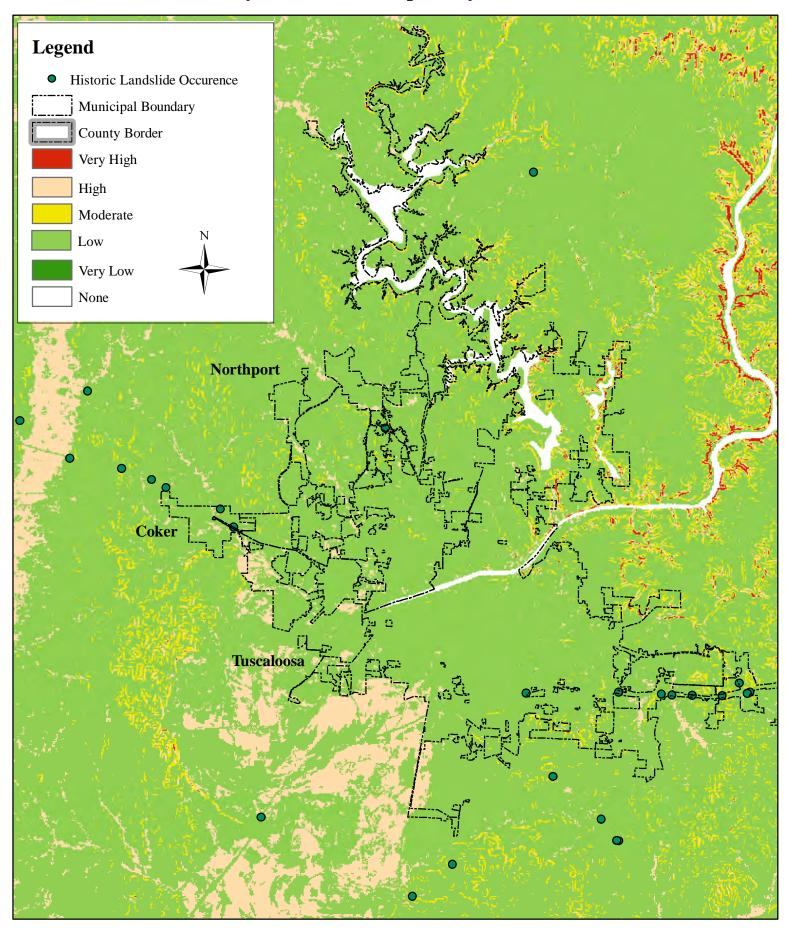




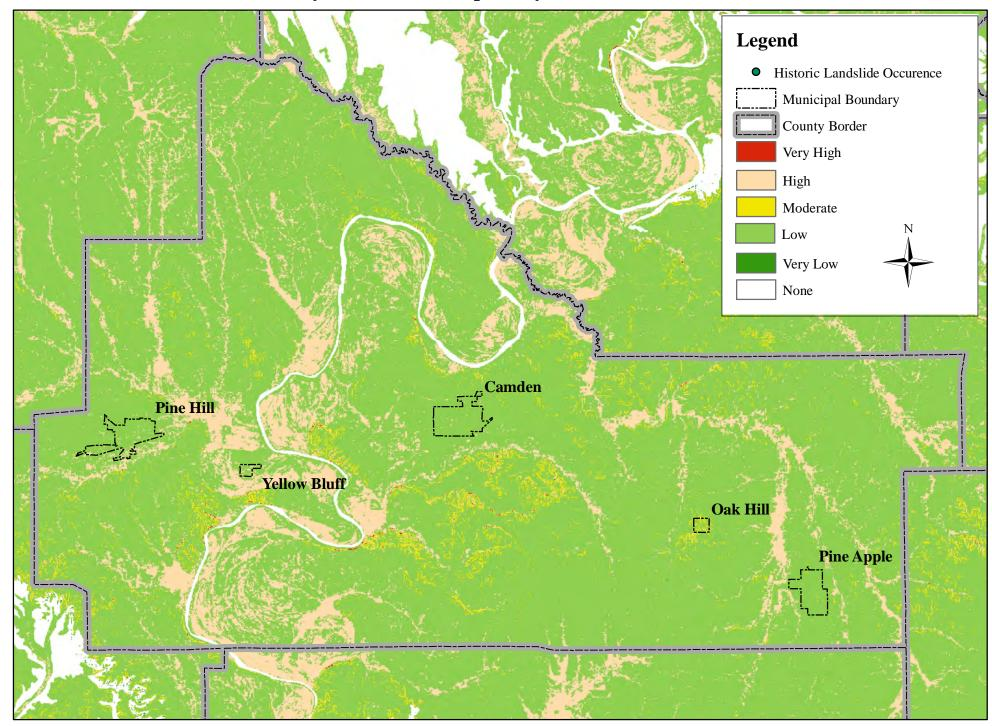
Bibb County Landslide Susceptibility and Historical Occurrence



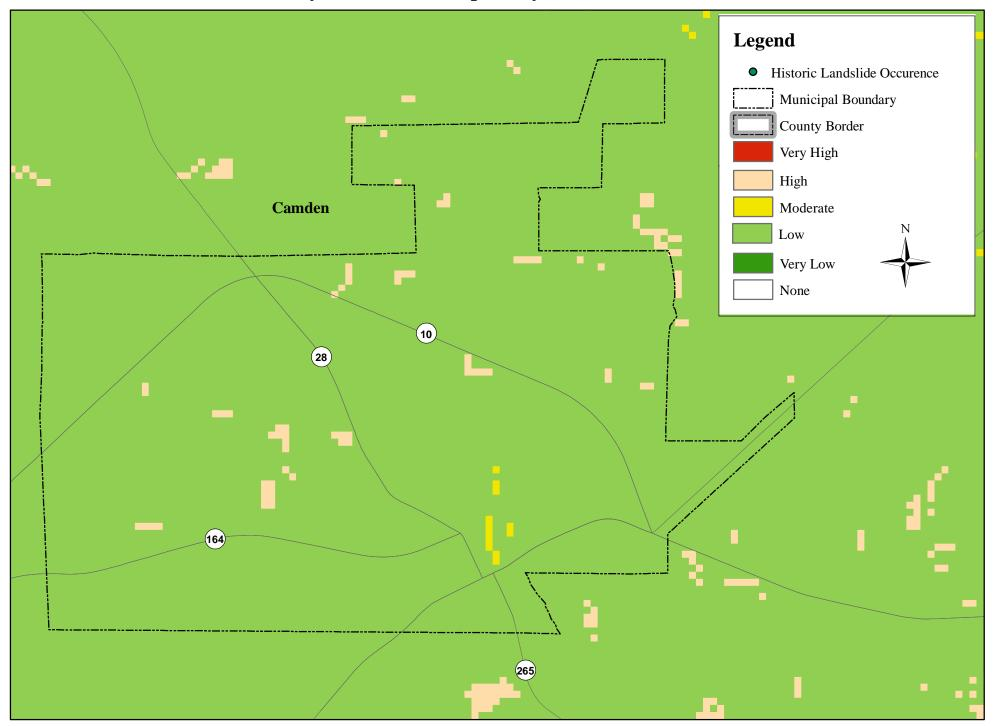




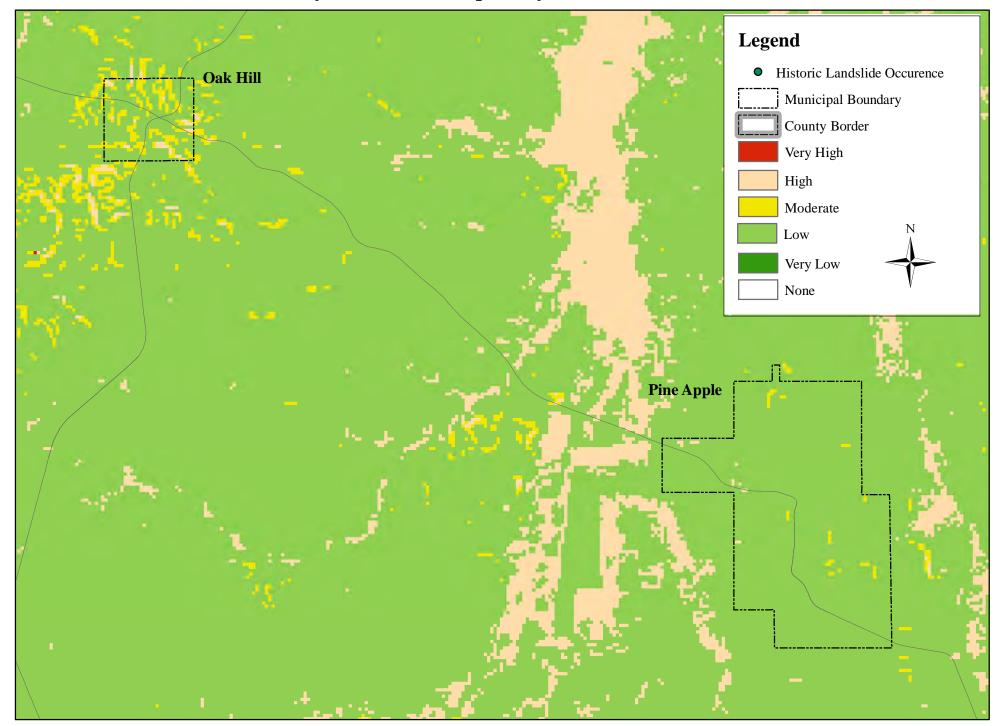
Wilcox County Landslide Susceptibility and Historical Occurrence



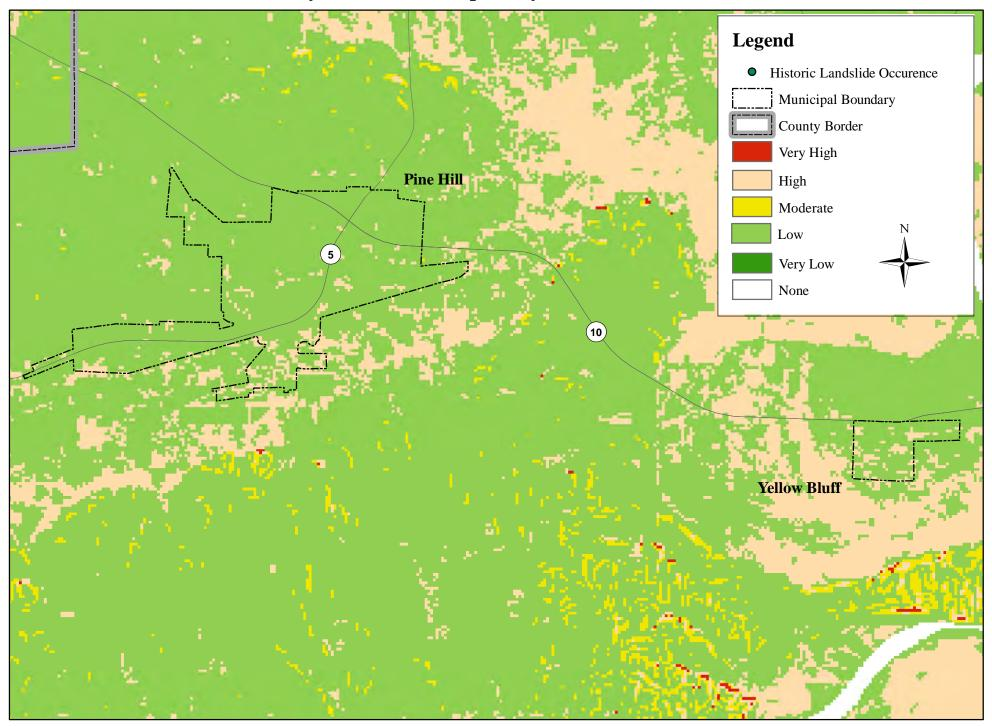
Wilcox County Landslide Susceptibility and Historical Occurrence



Wilcox County Landslide Susceptibility and Historical Occurrence



Wilcox County Landslide Susceptibility and Historical Occurrence



Appendix E

Land Subsidence Maps by Jurisdiction

Only jurisdictions with areas of potential development and/or past occurrences have jurisdiction maps

Bibb County Areas Underlain By Soluble Rocks with Potential for Karst or Pseudokarst Development

